

# North Area Transportation Alliance Retreat

April 16, 2021





#### **General Information**

- List of 2021 NATA reps and staff
- Mission Statement
- (Question for the group: Is the mission statement still relevant? Does it need any change?)

#### **History**

- Creation and purpose of NATA
- (Question for the group: has our purpose changed?)
- Relationship between NATA and Smart Commute
- Partnerships

#### **Reference Materials**

- RTD FasTracks Map
- RTD Director Regions
- CDOT Engineering Regions
- CDOT Commissioner Districts
- I-25 North Express Lanes Segments

#### <u>Spheres of Influence</u>

- Updated NATA Matrix of Influence
- RTD Accountability Committee
- State Legislature
- Front Range Passenger Rail
- Congressional Reps
- (Question for the Group: Who else should we be targeting?)

#### Major Projects

- Priority Projects List (ongoing)
- Updated Transportation Connections Handout (updated 2020)
- Transportation 101 videos (2021 task)
- (Question for the group: What should we add to the major project list?)

- Short term goals
- Longer term vision



carner@fedheights.org

Hthomas@fedheights.org

### 2021 Representatives



Community	Representative	Alternate	Senior Staff	Community	Representative	Alternate	Senior Staff
Adams County	Lynn Baca Commissioner Ibaca@adcogov.org	Seve O'Dorisio Commissioner sodorisio@adcogov.org	Chris Chovan	Firestone	Bobbi Sindelar Mayor bsindelar@firestoneco.gov	A.J. Krieger Town Manager akrieger@firestoneco.gov	A.J. Krieger
AC-REP	Deb Durand Ddurand@adamscountyrep.com	Tom Stone Chair, Board of Directors	Deb Durand	Frederick	Tony Carey Mayor tcarey@frederickco.gov	Bryan Ostler Town Administrator bostler@frederickco.gov	Kevin Ash
Brighton	Greg Mills Mayor gmills@brightonco.gov	Adam Cushing Councilmember Acushing@brightonco.gov	Mike Woodruff	Longmont	Joan Peck Councilmember Joan.peck@longmontcolorado.gov	Phil Greenwald Transportation Planner Phil.greenwald@longmontcolorado	Phil Greenwald
Broomfield	Liz Law-Evans Councilmember	Pat Quinn	John Hall			.gov	
	Elaw- evans@broomfieldcitycouncil.org	Mayor pquinn@broomfieldcitycouncil.org	Sarah Grant	Northglenn	Julie Mullica Councilmember jmullica@northglenn.org	Jenny Willford Mayor Pro tem jwillford@Northglenn.org	Brook Svoboda Sara Dusenberry
Commerce City	Nicole Frank Mayor Pro Tem nfrank@c3gov.com	Craig Hurst Councilmember churst@c3gov.com	Joe Wilson Roger Tinklenberg	Thornton	Jessica Sandgren Mayor Pro tem Jessica.sandgren@cityofthornton.net	Julia Marvin Councilmember Julia.marvin@cityofthornton.net	Kent Moorman
			Brent Soderlin Jodi Hardie	Westminster	Mayor Pro Tem hatchison@CityofWestminster.us  mart Commute  Joyce Downing	Jon Voelz	Debra Baskett
Dacono	Joe Baker	A.J. Euckert City Administrator	A.J. Euckert Jordan Eicherm			Councilmember jvoelz@cityofwestminster.us	
	Mayor jbaker@ci.dacono.co.us	AEuckert@ci.dacono.co.us	JOICIAITEICHEITH	Smart Commute Metro North		Karen Stuart Executive Director	Carson Priest Tammy Herreid
Erie	Jennifer Carroll Mayor jcarroll@erieco.gov	Malcom Fleming Town Administrator mfleming@erieco.gov	Todd Fessenden	Wetro North	jdowning@northglenn.org	Karen.stuart@smartcommuteme tronorth.org	Catherine Sanders
Federal Heights	Harold Thomas Mayor Pro Tem	Celeste Arner Councilmember	Tim Williams Renae Stavros				3



### Mission Statement



The North Area Transportation Alliance (NATA) is a partnership of public and private entities in the **North I-25 Corridor** working to identify, develop, advocate and lobby for transportation solutions that will enhance mobility, drive economic development and reduce traffic congestion in the north metro area.





#### **General Information**

- List of 2021 NATA reps and staff
- Mission Statement
- (Question for the group: Is the mission statement still relevant? Does it need any change?)

#### **History**

- Creation and purpose of NATA
- (Question for the group: has our purpose changed?)
- Relationship between NATA and Smart Commute
- Partnerships

#### **Reference Materials**

- RTD FasTracks Map
- RTD Director Regions
- CDOT Engineering Regions
- CDOT Commissioner Districts
- I-25 North Express Lanes Segments


#### <u>Spheres of Influence</u>

- Updated NATA Matrix of Influence
- RTD Accountability Committee
- State Legislature
- Front Range Passenger Rail
- Congressional Reps
- (Question for the Group: Who else should we be targeting?)

#### Major Projects

- Priority Projects List (ongoing)
- Updated Transportation Connections Handout (updated 2020)
- Transportation 101 videos (2021 task)
- (Question for the group: What should we add to the major project list?)

- Short term goals
- Longer term vision



# Creation and Purpose of NATA



### **Shared Values**



- Transportation improvements in the north metro area are key to future economic development including creating and retaining jobs for citizens, improving mobility and reducing traffic congestion in the north metro area.
- NATA should take all steps needed to ensure that needed transportation improvements are identified and included in appropriate DRCOG, RTD and CDOT plans and funding secured.

• FasTracks is an integral part of improving transportation in the Denver metro area and the integrity of a metro-wide fixed rail system depends upon the entire system being built. NATA should take actions needed to ensure that the entire FasTracks system is built.



### NATA & Smart Commute

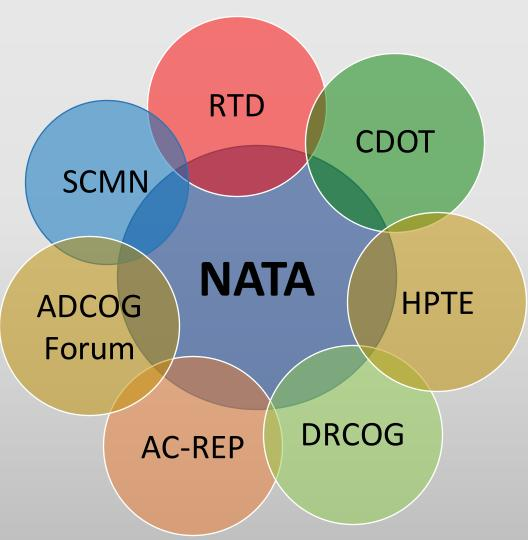


- NATA applied for DRCOG TMO Startup Grant (2011)
  - Support from 12 jurisdictions, ACED, and Metro North Chamber
- Thornton administered the TMO Startup Grant and paid invoices for the first two years
- Role of Smart Commute: membership organization
  - Created Legal Non-Profit Entity
  - Pursue private and public sector funding
  - Pursue grant funding opportunities
  - Public outreach activities
- Provide information, programs and advocacy for NATA's policies
- Current administrator for NATA



### NATA's Partners









#### **General Information**

- List of 2021 NATA reps and staff
- Mission Statement
- (Question for the group: Is the mission statement still relevant? Does it need any change?)

#### **History**

- Creation and purpose of NATA
- (Question for the group: has our purpose changed?)
- Relationship between NATA and Smart Commute
- Partnerships

#### **Reference Materials**

- RTD FasTracks Map
- RTD Director Regions
- CDOT Engineering Regions
- CDOT Commissioner Districts
- I-25 North Express Lanes Segments

#### **Spheres of Influence**

- Updated NATA Matrix of Influence
- RTD Accountability Committee
- State Legislature
- Front Range Passenger Rail
- Congressional Reps
- (Question for the Group: Who else should we be targeting?)

#### Major Projects

- Priority Projects List (ongoing)
- Updated Transportation Connections Handout (updated 2020)
- Transportation 101 videos (2021 task)
- (Question for the group: What should we add to the major project list?)

- Short term goals
- Longer term vision

#### LONGMONT O Downtown Longmont ERIE NIWOT Boulder Junction at Depot Square LAFAYETTE O Louisville LOUISVILLE Q North Thornton-Hwy 7 6-Table Mesa US 36-McCaslin **JPERIOR** BROOMFIELD US 36-Flatiron Eastlake-124th US 36-Broomfield US 36-Church Ranch NORTHGLENN WESTMINSTER Northglenn-112th THORNTON US 36-Sheridan O Thornton Crossroads-104th **FEDERAL** HEIGHTS Original Thornton-88th COMMERCE ARVADA CITY Commerce City-72nd 48th-Brighton at National Western 41st-Fox WHEAT RIDGE 35th-Downing Pepsi Center-

### RTD FasTracks





## RTD's Director Regions



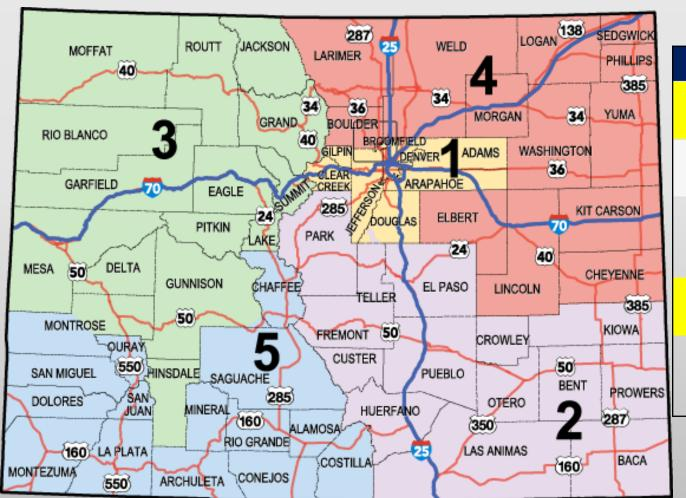
14261 ft		N 7
	Loromont Loromont	
3	Boulder Boulder	<i></i>
	Barr Kake Penver	Adams
Gripin ONT RANGE	B (	D
Clear-Creek	A A Aurora	Arapahoe
	Jefterson H	77-
and the second	Castle Rock	
	Douglas	
12431 ft	Pike National Forest	17
	forest distribution of the state of the stat	

Region	RTD Directors		
Α	Kate Williams	Kate.Williams@rtd-Denver.com	
В	Shontel Lewis	Shontel.lewis@rtd-Denver.com	
С	Angie Rivera-Malpiede	Angie.rivera-malpiede@rtd-Denver.com	
D	Bobby Dishell	Bobby.dishell@rtd-Denver.com	
E	Paul Rosenthal	Paul.rosenthal@rtd-Denver.com	
F	Bob Broom	Bob.broom@rtd-Denver.com	
G	Julien Bouquet	Julie.bouquet@rtd-Denver.com	
Н	Doug Tisdale	Doug.tisdale@rtd-Denver.com	
ı	Erik Davidson	Eri k.d avi dson@rtd.Denver.com	
J	Vince Buzek	Vince.Buzek@rtd.Denver.com	
K	Troy Whitmore	Troy.Whitmore@rtd.Denver.com	
L	Shelley Cook	Shelley.cook@rtd.Denver.com	
M	Marjorie Sloan	Marjorie.sloan@rtd-Denver.com	
N	Peggy Catlin	Peggy.catlin@rtd.Denver.com	
0	Lynn Guissinger	Lynn.guissinger@rtd-Denver.com	



# CDOT's Engineering Regions



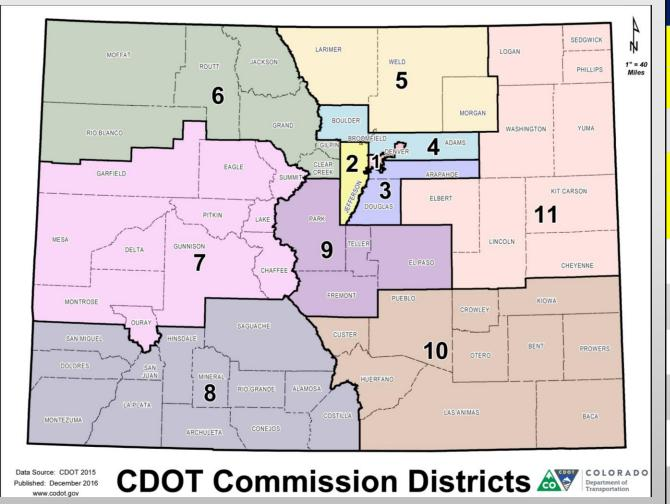


Region#	Regional Transportation Directors	
1	Paul Jesaitis 2829 W. Howard Pl., Denver, CO 80204	303-759-2368
2	Richard Zamora 5615 Wills Blvd. Pueblo, CO 81008	719-562-5568
3	Michael Goolsby 222 South 6th St., #317, Grand Junction, CO 81501	970-243-2368
4	Heather Paddock 10601 West 10th St., Greeley, CO 80634	970-350-2368
5	Julie Constan 3803 North Main Ave., #306, Durango, CO 81301	970-385-1423

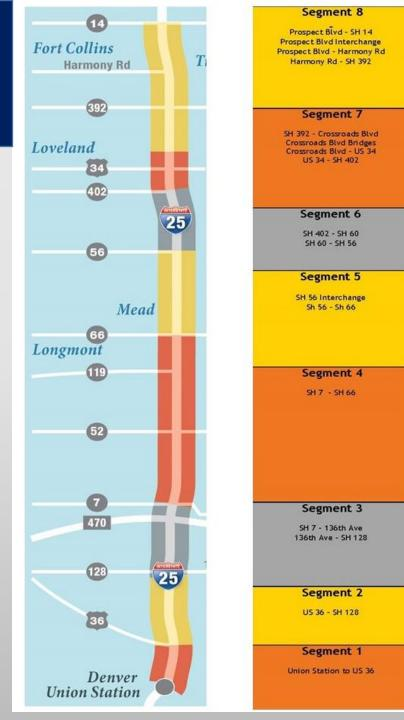


# CDOT's Commission Districts





Region #	CDOT Transportation Commissioners		
1	Shannon Gifford	Commissioner.gifford@state.co.us	
2	Don Stanton	Commissioner.stanton@state.co.us	
3	Eula Adams	Commissioner.adams@state.co.us	
4	Karen Stuart	Commissioner.stuart@state.co.us	
5	Kathleen Bracke	Commissioner.bracke@state.co.us	
6	Barbara Vasquez	Commissioner.vasquez@state.co.us	
7	Kathy Hall	Commissioner.hall@state.co.us	
8	Sidny Zink	Commissioner.zink@state.co.us	
9	Lisa Hickey	Commissioner.hickey@state.co.us	
10	Bill Thiebault	Commissioner.thiebault@state.co.us	
11	Gary Beedy	Commissioner.beedy@state.co.us	



### **I-25 Project Segments**



- <u>Segments 6, 7 and 8:</u> Express Lanes partially funded and under construction. Project includes reconstruction of some bridges, new interchanges and mobility hubs.
- <u>Segment 5:</u> Express lanes planned but unfunded. Mobility hubs funded and under construction at Berthoud.
- <u>Segment 4:</u> Express Lanes planned but unfunded. Mobility hub at Firestone/Longmont in planning and design phase.
- <u>Segment 3:</u> Express Lanes completed to NWP/E-470. Express Lanes gap from NWP/E-470 to SH 7. Reconstruction of existing I-25/SH7 interchange to a diverging diamond interchange and mobility hub planned but unfunded.
- <u>Segment 2:</u> Express Lanes completed. Planned but still unfunded improvements for this segment include general purpose lanes, auxiliary lanes between intersections, 88<sup>th</sup> bridge reconstruction, inside and outside shoulders and bus operational improvements.
- <u>Segment 1:</u> Unfunded proposal for Express Lanes conversion to bi-directional lanes





#### **General Information**

- List of 2021 NATA reps and staff
- Mission Statement
- (Question for the group: Is the mission statement still relevant? Does it need any change?)

#### **History**

- Creation and purpose of NATA
- (Question for the group: has our purpose changed?)
- Relationship between NATA and Smart Commute
- Partnerships

#### Reference Materials

- RTD FasTracks Map
- RTD Director Regions
- CDOT Engineering Regions
- CDOT Commissioner Districts
- I-25 North Express Lanes Segments

#### **Spheres of Influence**

- Updated NATA Matrix of Influence
- RTD Accountability Committee
- State Legislature
- Front Range Passenger Rail
- Congressional Reps
- (Question for the Group: Who else should we be targeting?)

#### **Major Projects**

- Priority Projects List (ongoing)
- Updated Transportation Connections Handout (updated 2020)
- Transportation 101 videos (2021 task)
- (Question for the group: What should we add to the major project list?)

- Short term goals
- Longer term vision



### Matrix of Influence



Organization	ion Specific Body Individual		Geographic Location
	TLRC	Faith Winter (Chair), Matt Gray (Vice Chair)	Westminster, Broomfield
State Legislature	Senate Transportation Committee	Faith Winter (Chair)	Westminster
	House Transportation Committee	Matt Gray (Vice Chair)	Broomfield
	Transportation Commissioner District 4	Karen Stuart (Chair)	Broomfield, Adams County, Boulder County
	Transportation Commissioner District 5	Kathleen Bracke	Weld County, Larimer County, Morgan County
CDOT	RTC	Karen Stuart	Broomfield, Adams County, Boulder County
	STAC	Ashley Stolzmann	Louisville
	CML	Karen Stuart (CDOT Rep.)	Broomfield, Adams County, Boulder County
	НРТЕ	Karen Stuart (Board Member)	Broomfield, Adams County, Boulder County
	Leadership on Executive Committee	Ashley Stolzmann	Louisville
DRCOG	TAC	Kent Moorman (Chair), Debra Baskett, Brook Svoboda, Phil Greenwald, Kevin Ash, Sarah Grant, Carson Priest	Thornton, Westminster, Northglenn, Longmont, Frederick, Broomfield, SCMN

Organization	Specific Body Individual		Geographic Location
	District Director I	Erik Davidson	Broomfield, Longmont, Thornton
	District Director J	Vince Buzek	Federal Heights, Thornton, Westminster, Northglenn, Adams County
	District Director K	Troy Whitmore	Brighton, Commerce City, Thornton
	District Director L	Shelley Cook	Arvada, Adams County
RTD	District Director O	Lynn Guissinger	Boulder, Louisville
	RTC	Vince Buzek	Federal Heights, Thornton, Westminster, Northglenn, Adams County
	Accountability Committee	Julie Mullica (Governance Committee Chair)	Northglenn
	CAC	Nancy McNally / Catherine Sanders	Westminster/SCMN, Northglenn
CA II	Executive Board	Jessica Sandgren	Thornton
CML	Policy Committee	Anita Seitz (Chair)	Westminster
MACC	Transportation Committee	Steve O'Dorisio	Adams County
CC4CA	Membership	Jenny Willford, Anita Seitz	Northglenn, Westminster



# Front Range Passenger Rail Commission



Voting Members			
Jill Gaebler	Pikes Peak Area Council of Governments		
Jacob Riger	Denver Regional Council of Governments		
Nathan Anderson	Class 1 Railroad Representative - Union Pacific Railroad		
Chris Wiseman	Pueblo Area Council of Governments		
Becky Karasko	North Front Range Metropolitan Planning Organization		
Rick Klein	Resident of Huerfano, Las Animas, Otero, or Pueblo Counties		
Sal Pace, Vice Chair	Passenger Rail Advocate		
DJ Mitchell	Class 1 Railroad Representative - BNSF Railway		
Phil Rico	South Central Council of Governments		
Jim Souby, Chair	Passenger Rail Advocate		
Bill Van Meter	Regional Transportation District		

Non-Voting Members		
David Singer	Colorado Department of Transportation (DTR/Director)	
Rob Eaton	Amtrak	
Dale Steenbergen	Cheyenne, Wyoming, Chamber of Commerce	

The Passenger Rail Commission (aka, the Southwest Chief & Front Range Passenger Rail Commission) coordinates and oversees efforts by state and local governments—and cooperates with Kansas, New Mexico, Amtrak and the BNSF Railway (BNSF)—to ensure completion of track repairs and upgrades required to continue Southwest Chief Rail service in Colorado.

Additionally, the Commission facilitates the development of a Front Range Passenger Rail system, as well as legislation for rail service in and along the I-25 corridor that is a well-integrated component of a modern, efficient and cost-effective multimodal transportation system.



# Congressional Delegation



- Senator Bennet: James Thompson, james thompson@senate.bennet.gov
- Senator Hickenlooper: Shad Murib, shad murib@senate.hickenlooper.gov
- Rep. Neguse: Kim Redd, kim.redd@house.mail.com
- Rep. Perlmutter: Jeremy Rodriguez, jeremy rodriguez@mail.house.gov
- Rep. Crow: Kevin Vargas, <u>Kevin.Vargas@mail.house.gov</u>





#### **General Information**

- List of 2021 NATA reps and staff
- Mission Statement
- (Question for the group: Is the mission statement still relevant? Does it need any change?)

#### **History**

- Creation and purpose of NATA
- (Question for the group: has our purpose changed?)
- Relationship between NATA and Smart Commute
- Partnerships

#### **Reference Materials**

- RTD FasTracks Map
- RTD Director Regions
- CDOT Engineering Regions
- CDOT Commissioner Districts
- I-25 North Express Lanes Segments

#### **Spheres of Influence**

- Updated NATA Matrix of Influence
- RTD Accountability Committee
- State Legislature
- Front Range Passenger Rail
- Congressional Reps
- (Question for the Group: Who else should we be targeting?)

#### **Major Projects**

- Priority Projects List (ongoing)
- Updated Transportation Connections Handout (updated 2020)
- Transportation 101 videos (2021 task)
- (Question for the group: What should we add to the major project list?)

- Short term goals
- Longer term vision



### NATA Project Priority List




### **Priority Projects**

- North I-25 Preferred Package from PEL Study (US 36 SH 7)
- I-25 Managed Lanes (120<sup>th</sup> E470)
- I-25 Managed Lanes (E-470 SH 7)
- I-25 and SH 7 Interchange
- I-25 Express Lanes conversion to bi-directional
- I-25 Regional Bus Service (Longmont Denver)
- I-270 Corridor Improvements
- I-270 60<sup>th</sup> & US 85 Intersection Improvements
- RTD FasTracks Phase II (124<sup>th</sup> to 162<sup>nd</sup>)

- 128<sup>th</sup> between Pecos Zuni Improvements
- 120<sup>th</sup> BRT Improvements
- SH 7 BRT Improvements Brighton Boulder
- SH 52 Improvements (Dacono and Frederick)
- US 85 & 120<sup>th</sup> PEL: New Interchange
- Sheridan Blvd. US 36 88<sup>th</sup> Improvements
- RTD B-Line / NW Rail (Westminster Downtown Westminster)

<sup>\*</sup> Projects highlighted in yellow are on CDOT 10-Year Plan \*



### SHARED VISION

The North Area Transportation Alliance (NATA) is a partnership of public and private entities working to identify, develop, advocate, and promote transportation solutions enhancing mobility, driving economic development, and reducing traffic congestion in the north metro Denver area.

The NATA coalition is comprised of thirteen jurisdictions, Adams County Regional Economic Partnership and Smart Commute Metro North Transportation Management Organization. Established in 2009, NATA meets monthly to identify projects, strategies, and policies that further our regional transportation priorities.

Our collective goal for multi-modal solutions is built on partnership relationships with CDOT, RTD and our stakeholder community. Cooperatively established criteria identifies and supports our most important transportation projects and services. Our priorities ensure a balanced, equitable and manageable number of projects that are most important to our member jurisdictions.

The north metro area shares a vision for transportation and transit improvements ensuring economic vitality. 1-25 is our region's backbone of commerce, but we are not keeping up with the transportation demands needed to maintain our competitive edge.

PEOPLE ARE ALREADY HERE

720K

NATA CURRENT POPULATION

#### Keep Workforce Moving

Local planning anticipates the additional development of the health care sector, science and technology parks, distribution centers and partnership education facilities.

#### Local Investment

NATA's local governments have made significant investments to support regional highway and transit improvements. Future transportation investments will include innovative technology for mobility options that will improve safety, alleviate congestion and improve air quality.

A SINGLE DAY
ON 1-25 SEES
260,000 CARS

= 25,000 Cars



#### Transportation Investments

The north metro region is fast growing and rich with economic opportunity for commercial and residential development. With over 55,000 new residences planned and over 4,000 acres available for commercial, industrial and retail development, this region rivals any in Colorado for future economic investment.

In the spring of 2020, the Colorado Department of Transportation (CDOT) completed construction and implementation of 24 miles of Express Lanes on I-25 from US 36 to NWP/E-470. These Express Lanes provide a more efficient travel lane for existing express bus service, and when completed to I-25/CO7 sometime in the future, can facilitate Bus Rapid Transit service to and from the northern reaches of NATA.

The Regional Transportation District (RTD) opened the first segment of the N Line, a 18-mile commuter rail service from Denver Union Station to Thornton in September 2020. This 13 mile portion of the N Line includes 7 stations from Eastlake at 124th to Denver Union Station with station stops in Thornton, Northglenn, and Commerce City. Transit Oriented Development (TOD) are planned for and expected to flourish near N Line stations. With this transit addition, some, but not all of the NATA jurisdictions are now connected to the greater FasTracks system serving the Denver metro area. The completion of FasTracks continues to be a priority for NATA.



#### WE ARE NATA Adams County: Innovation and Inclusivity Adams County is one of the largest and fastest growing counties in Colorado, its vibrant communities create an incredible regional economy. LONGMONT while also providing the transportation infrastructure that supports Colorado's economy. Adams County focuses on education and economic prosperity; high performing, fiscally sustainable government; quality of life; safe, reliable infrastructure; and community enrichment. CO 119 FIRESTONE community north of Denver, where it is easy for Tri-Towns residents, workers and visitors to make personal, cultural, and transportation connections. As the saying goes, "You belong in Longmont". residents that small town feel just FREDERICK north of the major metropolitan area CO 52 of Denver, Transit opportunities along I-25 will provide much needed mobility options for residents and workforce. DACONO ERIE Quality of Life & Economic Growth Erie is building a thriving mixed-use Town Center, has flex/light industrial opportunities at the Erie Airport; and the 600-acre Erie Gateway on I-25 combines commercial, mixed-use retail, entertainment and housing. Easy access to CO 7 Colorado's world-class research, academic, and recreation, with a small-town feel. A Sustainable Community BRIGHTON Brighton is poised to foster sustains residential and commercia development within key active Urban Centers. But Rapid Transit along CD 7 and future rapid transit connecting Connected Commu Commerce City and Denver to Brighton are crucial to the city's vision. Along I-25, Broomfield is a fast growing community with a variety of NORTHWEST PARKWAY housing options and employment opportunities in health care, high E-470 tech, and R&D complimented by an array of service industry and retail lobs. Transit along CD 7 and Improvements to I-25 are Imperative to alleviate significant traffic and Multi-modal improve air quality regionally. Thorston's multi-model transportation system is essential to economic developme BROOMFIELD and safely moving people, goods, and services. Necessary safety and system THORNTON Improvements Include I-25, CO 7, CO 44 and arterial street projects; implementation of X+# Bus Rapid Transit and commuter rail; and, build-out of the transit, bloycle and pedentrian network. Rising to Great Heights Federal Heights is home to Water Work one of the largest water parks in the nation. With thousands of summer visitors, Vibrant, diverse community proximity to Denver and over 1,500 Arts and culture is at the heart of Northglenn's NORTHGLENN amplement afficient traffic flow, account to community spirit, from events to the many efficient transit and multi-modal sculptures and murals throughout the city. This transportation opportunities is important to FEDERAL focus is intrinsically linked to the new the city's economic vitality. HEIGHTS Recreation Center and broader Civic Campus development that expects to provide expanded apportunities for public events, new businesses, 1-270 WESTMINSTER Crossroads to Commerce COMMERCE mixed-use development and community, as

COMPLETION

OF B-LINE

well as a regional destination. Extending the

B-Line will support its full potential as a

sustainable urban center of the Colorado

Front Range.

#### PRIMARY PROJECTS

- I-25 Highway Infrastructure and Transit Improvements:
  - US 36 to CO 7 Safety and Operational Improvements
  - I-25 Express Lanes complete to CO 7
  - I-25 / CO 7 Interchange Replacement DDI and Mobility Hub
  - Bi-directional Express lanes from Downtown Denver
  - I-25 Bus Rapid Transit Service from Denver Union Station to CO 119
- I-270 Infrastructure Improvements:
  - Safety, Operational and Capacity Improvements
- 120th Ave. Infrastructure and Transit Improvements:
  - Safety and Operational Improvements
  - Arterial Bus Rapid Transit Improvements from **Broomfield to Brighton**
- CO 7 Arterial Bus Rapid Transit Improvements from **Boulder to Brighton**
- CO 52 Safety Improvements, Road Widening and Intersection Improvements
- US 85 Interchange at 120th Avenue
- Sheridan Blvd. Safety Improvements:
  - · Road Widening from US 36 to Sheridan Blvd.
  - Bikeway Underpass
- 104<sup>th</sup> Avenue (CO 44) Safety Improvements
- RTD FasTracks N Line Completion to CO 7
- RTD FasTracks B Line Constructed to 88th Avenue / Harlan Street

\* A complete list and description of NATA priority projects can be found at

North Metro area in the logistics and distribution

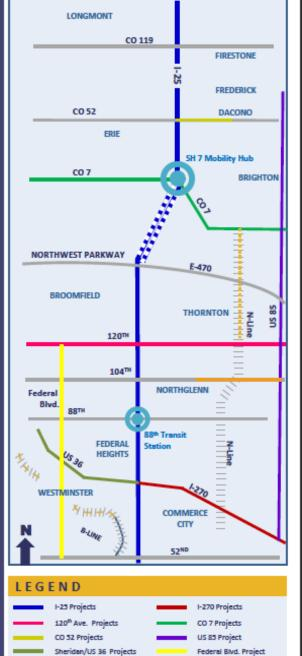
Industries. I-270 is the critical link that intersects

the city, connecting I-25 to I-70 for a host of

freight logistics and distribution centers.



NORTH AREA TRANSPORTATION ALLIANCE www.northareatransportation.net



NW & North Metro

Rail Line Projects

104TH Ave. Project

Station Projects

Mobility Hub / Transit







#### **General Information**

- List of 2021 NATA reps and staff
- Mission Statement
- (Question for the group: Is the mission statement still relevant? Does it need any change?)

#### **History**

- Creation and purpose of NATA
- (Question for the group: has our purpose changed?)
- Relationship between NATA and Smart Commute
- Partnerships

#### **Reference Materials**

- RTD FasTracks Map
- RTD Director Regions
- CDOT Engineering Regions
- CDOT Commissioner Districts
- I-25 North Express Lanes Segments

#### **Spheres of Influence**

- Updated NATA Matrix of Influence
- RTD Accountability Committee
- State Legislature
- Front Range Passenger Rail
- Congressional Reps
- (Question for the Group: Who else should we be targeting?)

#### Major Projects

- Priority Projects List (ongoing)
- Updated Transportation Connections Handout (updated 2020)
- Transportation 101 videos (2021 task)
- (Question for the group: What should we add to the major project list?)

- Short term goals
- Longer term vision



### NATA FOCUS 2021



- Short term goals
  - 2021 Transportation Funding Bill
  - "American Jobs Plan" Federal Transportation Funding
  - Bill to "Create Front Range Passenger Rail District"
  - Front Range Passenger Rail
- Longer term vision